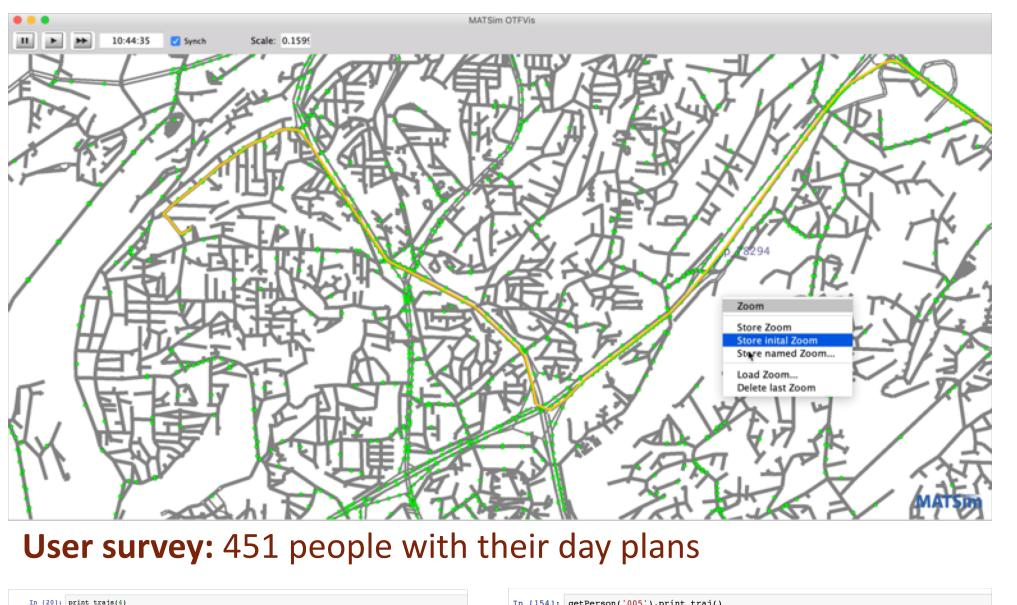
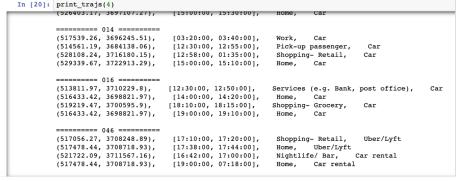
Realistic Transport Simulation with Open Data Guimu Guo*, Jalal Khalil, Da Yan, Virginia Sisiopiku

The Problem

MATSim: agent-based transport simulation





3702785.6 519515 05 3707745 6 520497.7, 3703029.62) 3703029.62 516227.31, 3695236.73 520497.7. 3703029.62) 20497.7. 3703029.62) (516227.31, 3695236.73 (517820.51, 3696054.02)

Legs of a Uber Driver

The Problem: to generate a <u>realistic population</u> from the <u>survey</u> as an input to MATSim for simulation

The simulation model can be used to study traffic problems such as road congestions, and impact of Uber traffic flow

The Challenges

Conventional Approach: Iterative Proportional Fitting (IPF) according to agents' attribute distribution in the US Census

Challenges: the small data problem (tackled with <u>open data</u>)

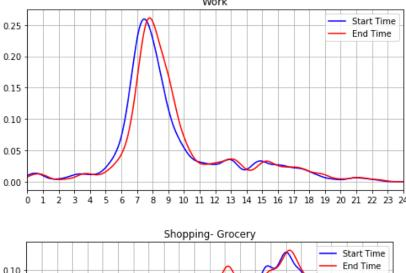
IPF only generates <u># of people</u> in each region; missing details like locations and activities

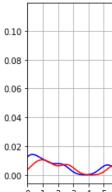
Sampling day plans?

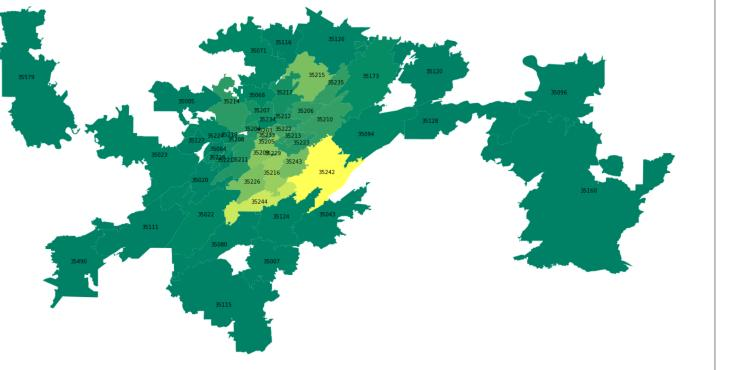


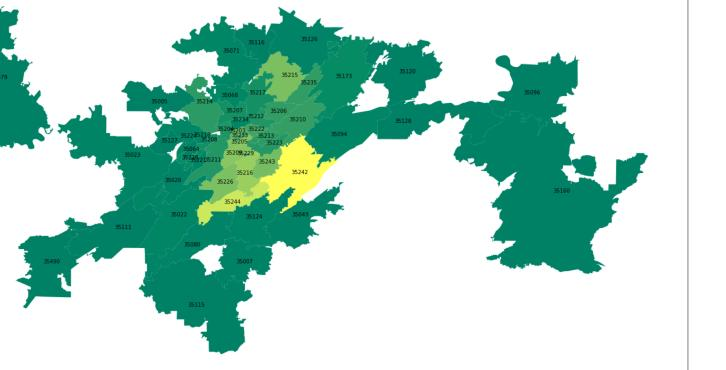
Data-Driven Approach: modeling (1) time, (2) location, (3) activities and (4) mode using generative machine learning models, with the help of open data.

Time Modeling using Kernel Density Estimation (KDE)





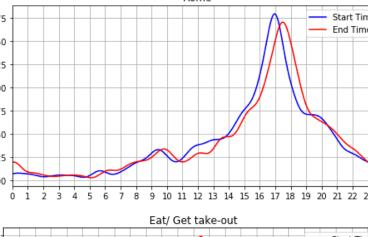




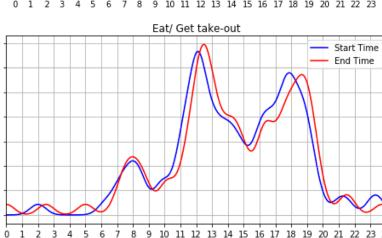
The University of Alabama at Birmingham, Contact: guimuguo@uab.edu

Our Solution

Activity start and end time distributions:







We can model the travel time using KDE similarly **Location Modeling with Open Data** Zip Code Tabulation Areas (ZCTA) from TigerWeb

Real addresses from OpenAddresses

IPF Source ZCTA marginal:

From American Community Survey (ACS), Variable "P03_0018E: COMMUTING TO WORK"

	NAME	DP03_0018E	zip code tabulation area
0	ZCTA5 35401	11636	35401
1	ZCTA5 35071	7141	35071
2	ZCTA5 35005	2777	35005
3	ZCTA5 35213	6409	35213
4	ZCTA5 35215	20017	35215
5	ZCTA5 35111	7809	35111
6	ZCTA5 35124	12974	35124
7	ZCTA5 35203	947	35203
8	ZCTA5 35206	6862	35206
9	ZCTA5 35209	16154	35209
10	ZCTA5 35218	2583	35218

Destination ZCTA marginal: Birmingham Business Alliance

2 Regions Financial Corporatio 3 St. Vincent's Health System 4 Children's of Alabama 5 AT&T 6 Honda Manufacturing of Alabama 7 Brookwood Baptist Health 8 Jefferson County Board of Eg 9 City of Birmingham 10 Mercodes-Benz U.S. Internati 11 Blue Cross-Blue Shield of Ala 12 Alabama Power Company 13 Birmingham Board of Educat 14 Jefferson County Commissio 142 Satellites Unlimited, Inc. 138 STERIS Corporation 144 Tractor & Equipment Company		2017 - 18	B METROPOLIT	AN BIRMINGHAM MAJOR EMPLOYERS:				35215	35173	35206	35209	35226	35205	35242	35223	35207	35233	
2 Regions Financial Corporatio 3 St. Vincent's Health System 4 Children's of Alabama 5 AT&T 6 Honda Manufacturing of Alab 7 Brookwood Baptist Health 8 Jefferson County Board of Ed 9 City of Birmingham 10 Mercedes-Benz U.S. Internati 11 Blue Cross-Blue Shield of Alab 12 Alabama Power Company 13 Birmingham Board of Educat 14 Jefferson County Commission 142 Satellites Unlimited, Inc. 138 STERIS Corporation 144 Tractor & Equipment Company		EMPLOYER	ESTIMATED NUMBER OF EMPLOYEES	PRODUCTS OR SERVICES	COUNTY	MUNICIPALITY	35215	6979	997	2493	499	0	499	0	0	0	997	
3 St. Vincent's Health System 4 Children's of Alabama 5 AT&T 6 Honda Manufacturing of Alat 7 Brookwood Baptist Health 8 Jefferson County Board of Ec 9 City of Birmingham 10 Mercedes-Benz U.S. Internat 11 Biue Cross-Blue Shield of Alat 12 Alabama Power Company 13 Birmingham Board of Educat 14 Jefferson County Commission 142 Satellites Unlimited, Inc. 138 STERIS Corporation 144 Tractor & Equipment Company	1	University of Alabama at Birmingham	23,000	Education and health care services	Jefferson	Birmingham	35173	2458	4916	1229	1229	0	1229	0	0	0	0	
4 Children's of Alabama 5 AT&T 6 Honda Manufacturing of Alat 7 Brookwood Baptist Health 8 Jefferson County Board of Ec 9 City of Birmingham 10 Mercedes-Berz U.S. Internat 11 Blue Cross-Blue Shield of Alat 12 Alabama Power Company 13 Birmingham Board of Educat 14 Jefferson County Commission 142 Satellites Unlimited, Inc. 138 STERIS Corporation 144 Tractor & Equipment Company	2	Regions Financial Corporation	9,000	Financial services, banking, corporate headquarters	Jefferson	Birmingham												
5 AT&T 6 Honda Manufacturing of Alat 7 Brookwood Baptist Health 8 Jefferson County Board of Ec 9 City of Birmingham 10 Mercedes-Benz U.S. Internat 11 Blue Cross-Blue Shield of Alat 12 Alabama Power Company 13 Birmingham Board of Educat 14 Jefferson County Commission 142 Satellites Unlimited, Inc. 138 STERIS Corporation 144 Tractor & Equipment Company	3	St. Vincent's Health System	5,100	Health care services, hospital network serving metro Birmingham	Jefferson	Birmingham	35206	2357	295	589	295	295	0	295	0	589	589	
6 Honda Manufacturing of Alat 7 Brookwood Baptist Health 8 Jefferson County Board of Ec 9 City of Birmingham 10 Mercedes-Benz U.S. Internat 11 Blue Cross-Blue Shield of Ala 12 Alabama Power Company 13 Birmingham Board of Educat 14 Jefferson County Commissio 14 Satellites Unlimited, Inc. 138 STERIS Corporation 144 Tractor & Equipment Company	1	Children's of Alabama	5,000	Health care services, regional specialized health care	Jefferson	Birmingham	35209	522	0	0	4441	2090	1567	2090	784	261	1045	
7 Brookwood Baptist Health 8 Jefferson County Board of Ec 9 City of Birmingham 10 Mercedes-Benz U.S. Internati 11 Blue Cross-Blue Shield of Alt 12 Alabama Power Company 13 Birmingham Board of Educat 14 Jefferson County Commissio 142 Satellites Unlimited, Inc. 138 STERIS Corporation 144 Tractor & Equipment Company	5	AT&T	4,517	Telecommunications, regional operations	Jefferson	Birmingham	00200		-	-								
8 Jefferson County Board of Ex 9 City of Birmingham 10 Mercedes-Benz U.S. Internati 11 Blue Cross-Blue Shield of Ala 12 Alabama Power Company 13 Birmingham Board of Educat 14 Jefferson County Commissio 142 Satellites Unlimited, Inc. 138 STERIS Corporation 144 Tractor & Equipment Company	5	Honda Manufacturing of Alabama	4,500	Manufacturing, vehicle assembly plant	Talladega	Lincoln	35226	446	0	0	2674	4457	446	1783	0	446	891	
9 City of Birmingham 10 Mercedes-Benz U.S. Internati 11 Blue Cross-Blue Shield of Ala 12 Alabama Power Company 13 Birmingham Board of Educat 14 Jefferson County Commission 142 Satellites Unlimited, Inc. 138 STERIS Corporation 144 Tractor & Equipment Company	7	Brookwood Baptist Health	4,459	Health care services, management	Jefferson	Birmingham			-	-					-			
10 Mercedes-Benz U.S. Internati 11 Blue Cross-Blue Shield of Ala 12 Alabama Power Company 13 Birmingham Board of Educat 14 Jefferson County Commission 142 Satellites Unlimited, Inc. 138 STERIS Corporation 144 Tractor & Equipment Company	3	Jefferson County Board of Education	4,400	Government, public education	Jefferson	Birmingham	35205	210	210	0	1468	0	3145	419	0	0	1887	
11 Blue Cross-Blue Shield of Ala 12 Alabama Power Company 13 Birmingham Board of Educat 14 Jefferson County Commission 14 Jefferson County Commission 142 Satellites Unlimited, Inc. 138 STERIS Corporation 144 Tractor & Equipment Company	Э	City of Birmingham	4,200	Government, city administration	Jefferson	Birmingham												
12 Alabama Power Company 13 Birmingham Board of Educat 14 Jefferson County Commission 142 Satellites Unlimited, Inc. 138 STERIS Corporation 144 Tractor & Equipment Company	0	Mercedes-Benz U.S. International, Inc.	3,600	Manufacturing, vehicle assembly plant	Tuscaloosa	Vance	35242	0	281	281	1684	1403	561	16557	281	0	1123	
13 Birmingham Board of Educat 14 Jefferson County Commissio 142 Satellites Unlimited, Inc. 138 STERIS Corporation 144 Tractor & Equipment Compan	1	Blue Cross-Blue Shield of Alabama	3,100	Financial services, insurance, corporate headquarters	Jefferson	Hoover												
14 Jefferson County Commission 142 Satellites Unlimited, Inc. 138 STERIS Corporation 144 Tractor & Equipment Company	2	Alabama Power Company	3,092	Utilities services, electrical, corporate headquarters	Jefferson	Birmingham	35223	0	0	0	227	0	453	227	1812	0	227	
142 Satellites Unlimited, Inc. 138 STERIS Corporation 144 Tractor & Equipment Compan	3	Birmingham Board of Education	2,721	Government, public education	Jefferson	Birmingham								-	-		-	
138 STERIS Corporation 144 Tractor & Equipment Compan	4	Jefferson County Commission	2,500	Government, county administration	Jefferson	Birmingham	35207	0	0	277	277	0	0	0	0	555	0	•
138 STERIS Corporation 144 Tractor & Equipment Compan				•••			35233	45	0	23	136	23	181	0	23	0	113	
144 Tractor & Equipment Compan	12	Satellites Unlimited, Inc.	300	Telecommunications, corporate headquarters, wired telecommunications carrier	Jefferson	Birmingham	35211	1381	0	691	691	1381	0	0	0	0	691	
	38	STERIS Corporation	300	Manufacturing (advanced), surgical appliance and supplies	Jefferson	Birmingham												
107 LL C. Consulty Associates inc.	14	Tractor & Equipment Company	300	Wholesale distribution, parts and equipment	Jefferson	Birmingham	35235	3337	667	667	0	0	0	667	0	0	0	
137 U. S. Security Associates Inc.	37	U. S. Security Associates Inc.	300	Maintenance, security services	Jefferson	Birmingham												
		Wood-Fruitticher Grocery Company	300	Wholesale distribution, food	Jefferson	Birmingham	35222	181	0	181	363	181	363	181	181	0	363	
140 Yorozu Automotive Alabama	10	Yorozu Automotive Alabama	300	Manufacturing, vehicle assembly plant supplier	Walker	Jasper		0	0	167	1004	167	1004	2175	335	0	836	

BBA Top Employer List

Generating agents' day plans using the IPF output matrix **Evaluation**

Comparison with real traffic data

MATSim ID	Interstate	Monitored Speed	Simulation Speed
50779678_0	I-65 N	59	58.17957611
50779764_0	I-65 N	57	55.39014001
50780374_1	I-20 W/ I-59 S	67	67.23911964
119869822_0	I-20 W/ I-59 S	63	68.11513108

Future Work

OpenStreetMap POI

```
>> NN 1 : dist = 0 min
supermarket (Publix): 33.465192, -86.819874
>> NN 2 : dist = 2 min
supermarket (aldi): 33.4639637, -86.8213989
>> NN 3 : dist = 3 min
supermarket (Walmart Neighborhood Market): 33.4678637, -86.
>> NN 1 : dist = 0 mir
supermarket (Publix): 33.403505, -86.8082925
>> NN 2 : dist = 27 min
supermarket (Whole Foods Market): 33.3771436, -86.8007887
```

>> NN 3 : dist = 29 min supermarket (Walmart Neighborhood Market): 33.428559, -86.

Video Demo



https://youtu.be/ZIm0WsmKB4E

IPF Output Matrix

	<pre>In [222]: root.print_maxDepth(3)</pre>
	+- ROOT, 443
	+- Home, 422
	+- Home, 23
	+- Home, 23
	+- Work, 170
	+- Home, 80
	+- Shopping- Grocery, 16
	+- Eat/ Get take-out, 10
8215147	+- Work, 10
0215147	+- Pick-up passenger, 9
	+- Shopping- Retail, 8
	+- Services (e.g. Bank, post office), 9
	+- Drop-off passenger, 4
	+- Shopping- Grocery, 49
	+- Home, 23
	+- Shopping- Grocery, 8
	+- Services (e.g. Bank, post office), 43
	+- Home, 12
91833	+- Shopping- Grocery, 6

